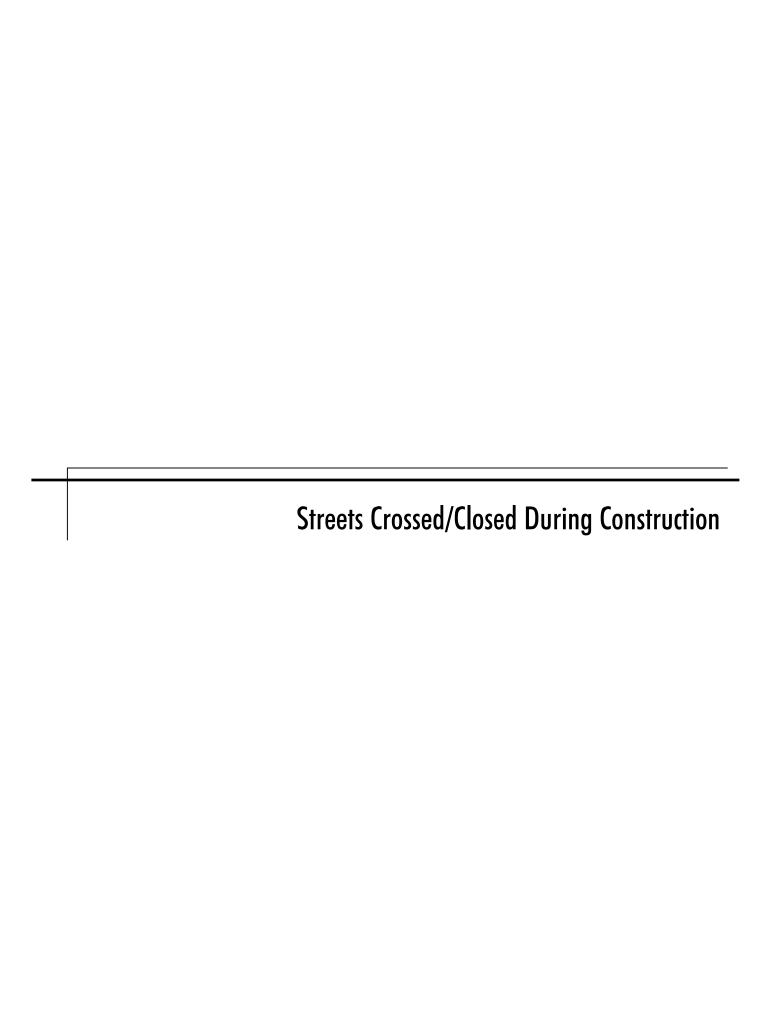
3.1.7 Assess How the Project Can Be Built (Constructability)

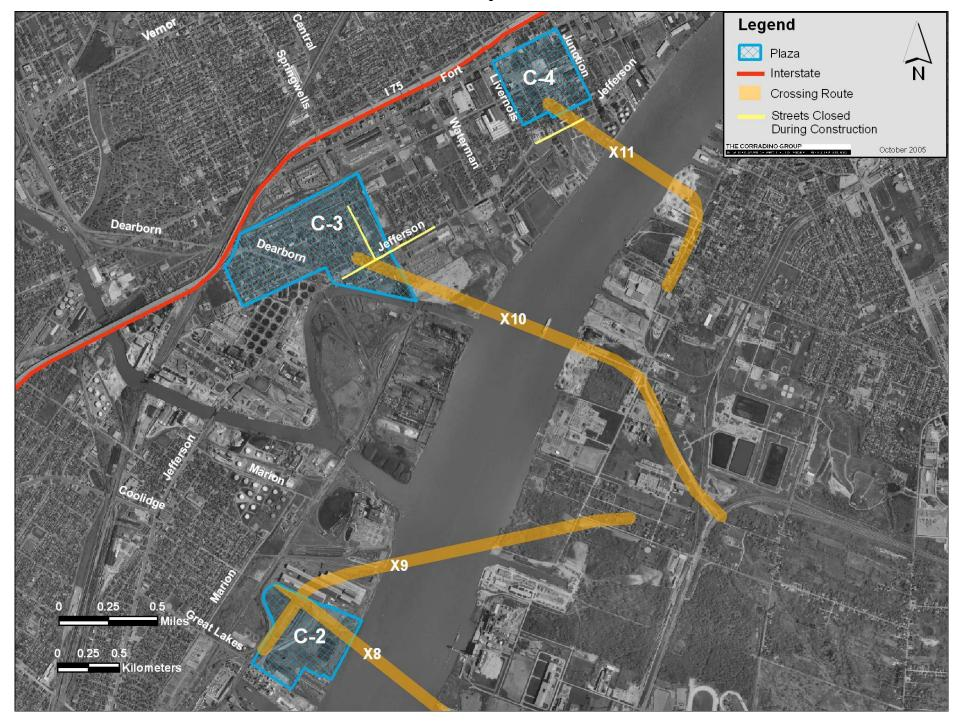


Streets Crossed/Closed During Construction S-1 through S-4

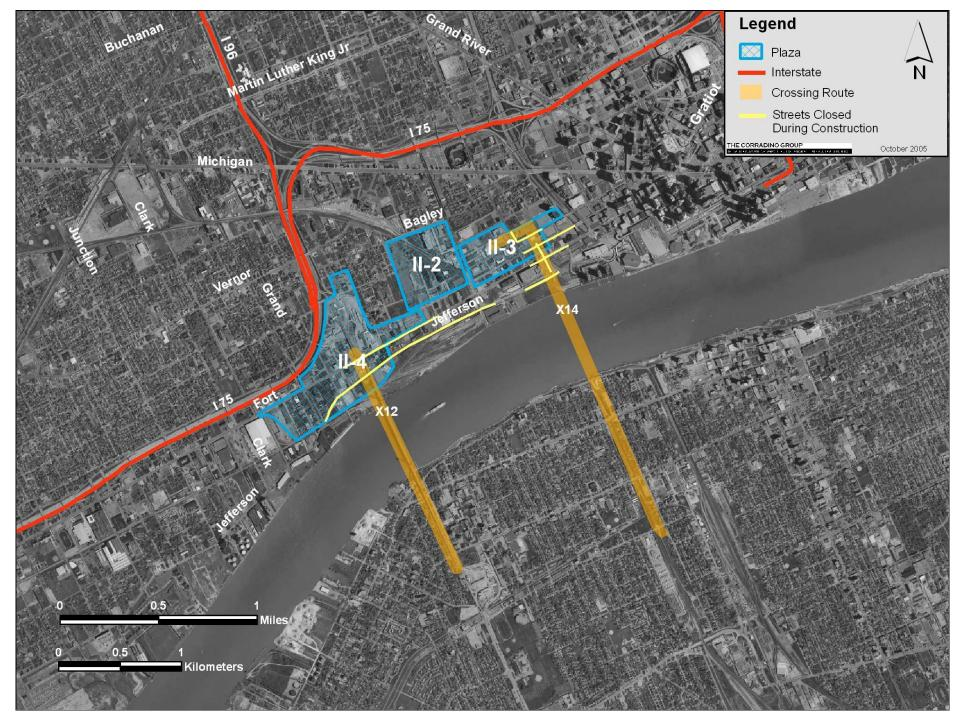


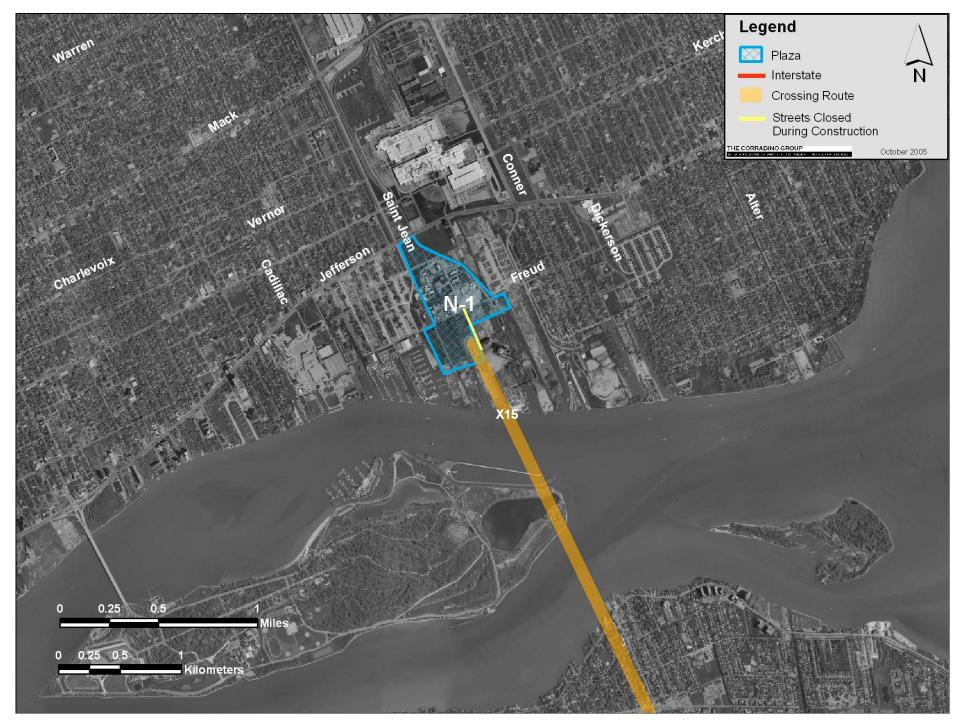


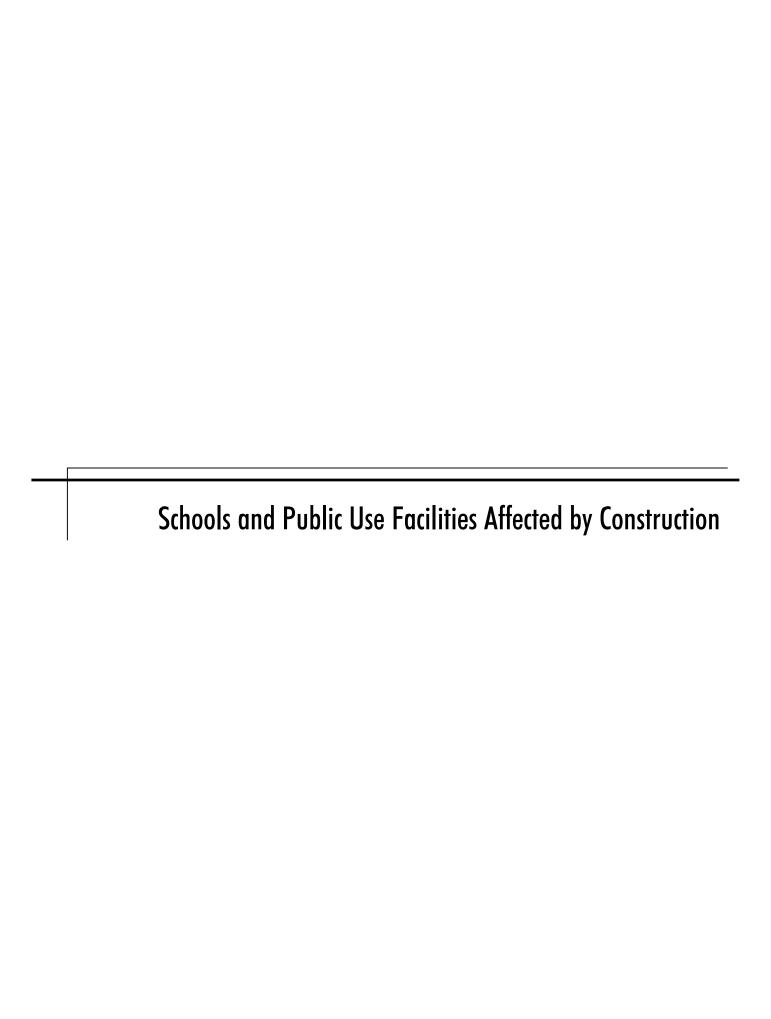
Streets Crossed/Closed During Construction C-2 through C-4



Streets Crossed/Closed During Construction II-2 through II-4

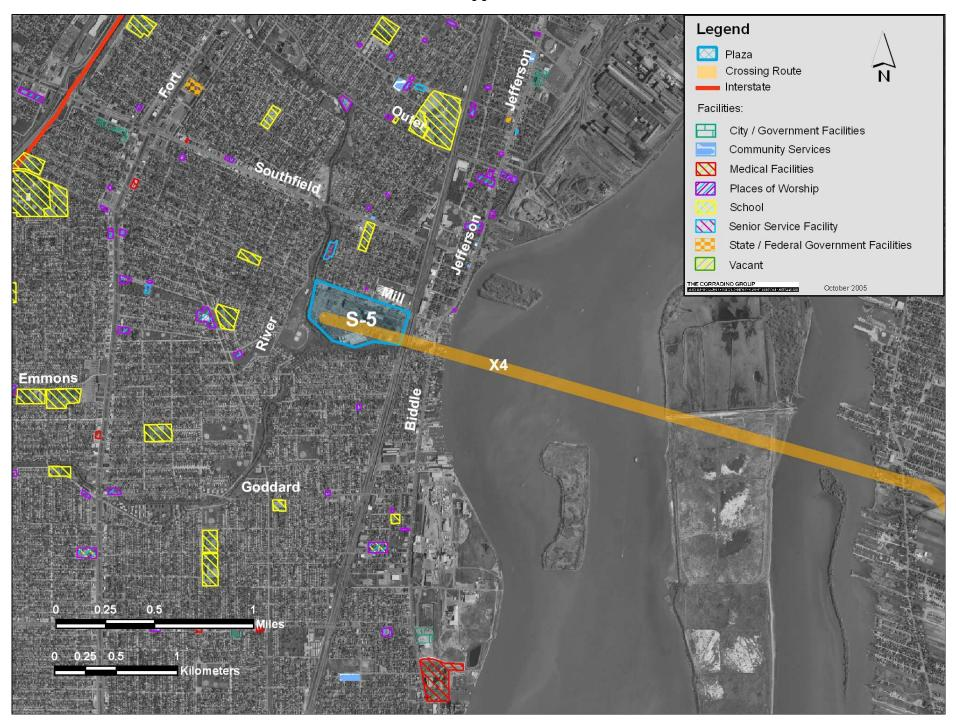




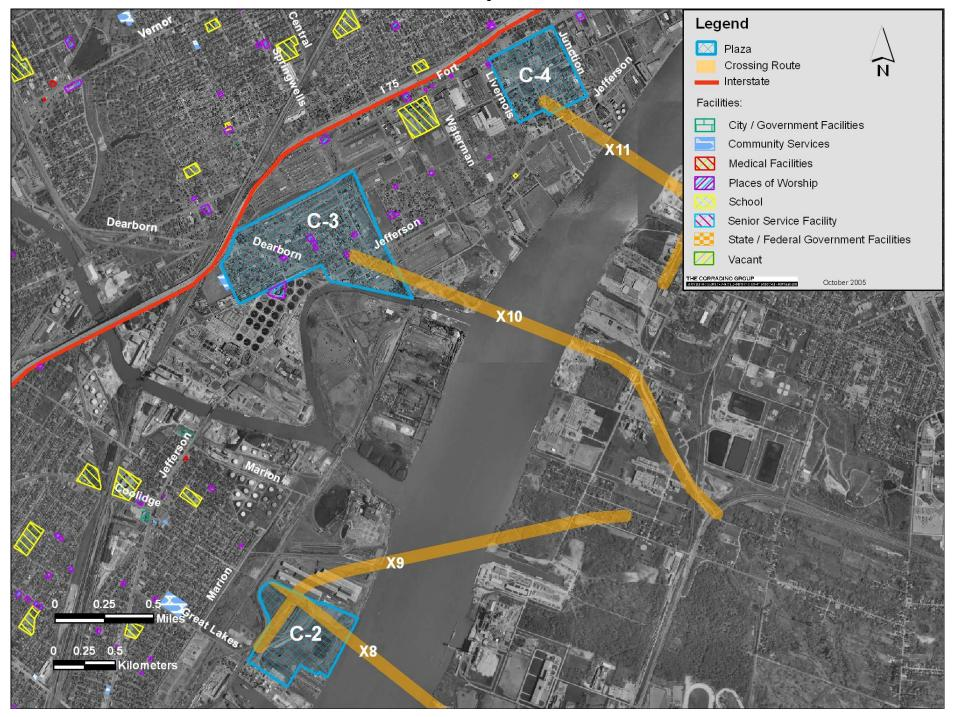


Schools and Public Use Facilities Affected S-1 through S-4

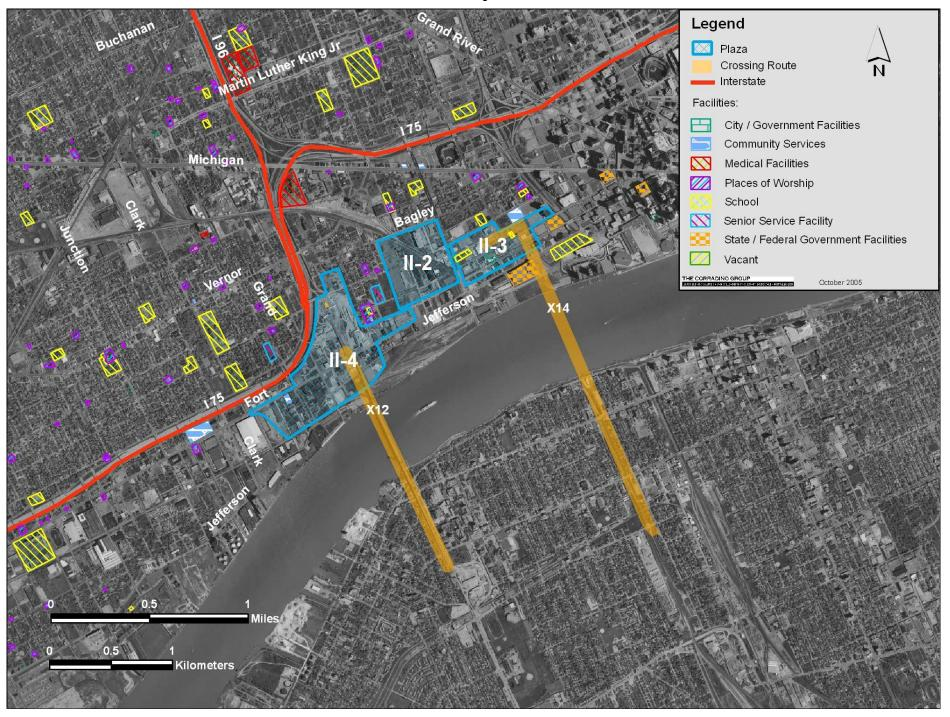


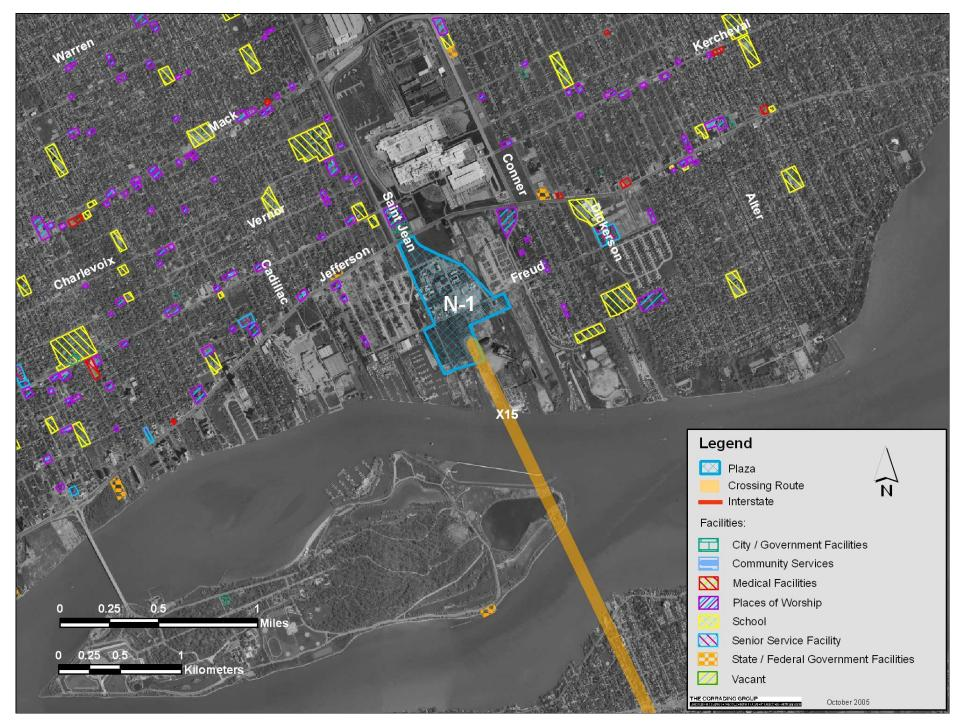


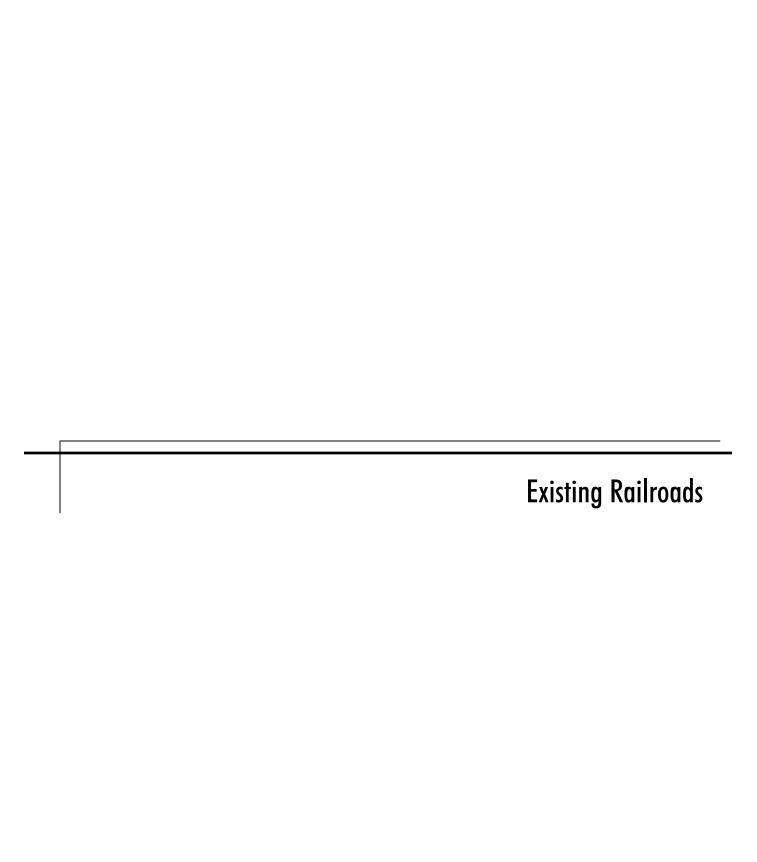
Schools and Public Use Facilities Affected C-2 through C-4



Schools and Public Use Facilities Affected II-2 through II-4

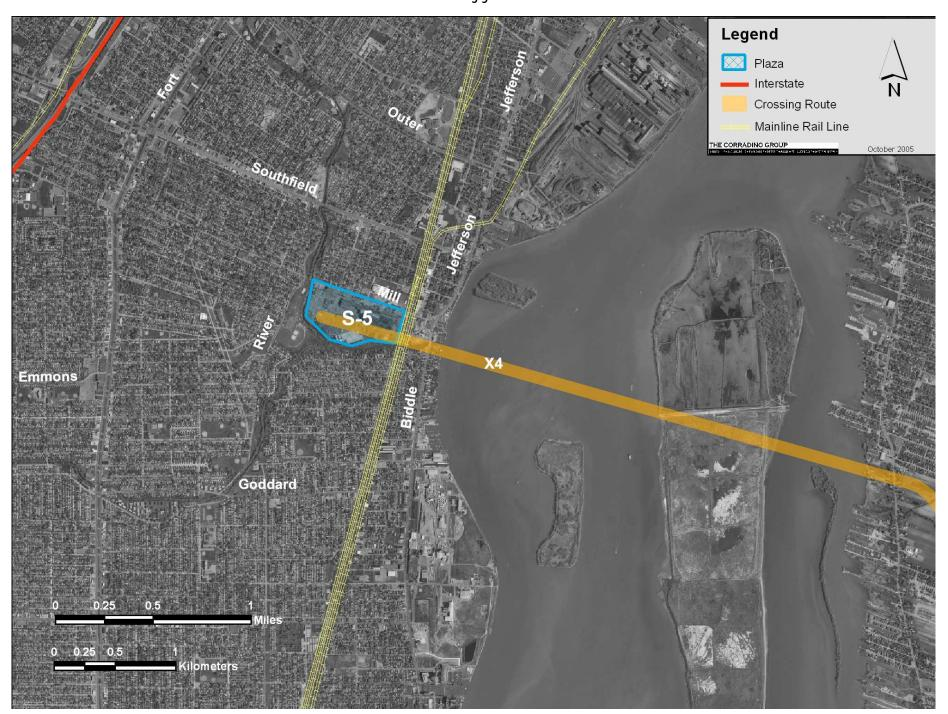




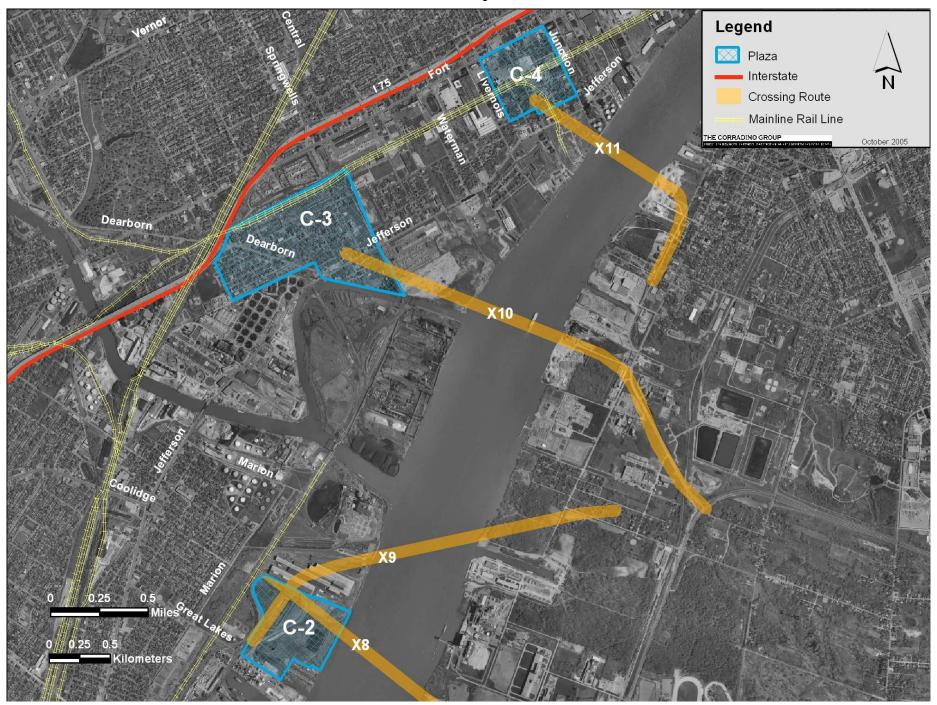


Existing Railroads S-1 through S-4

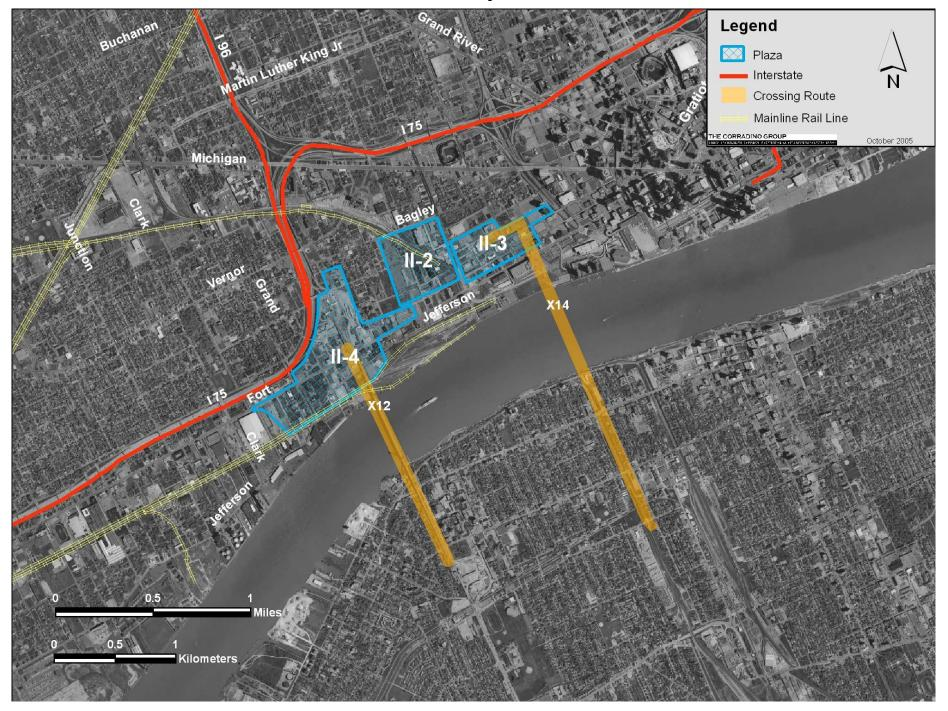




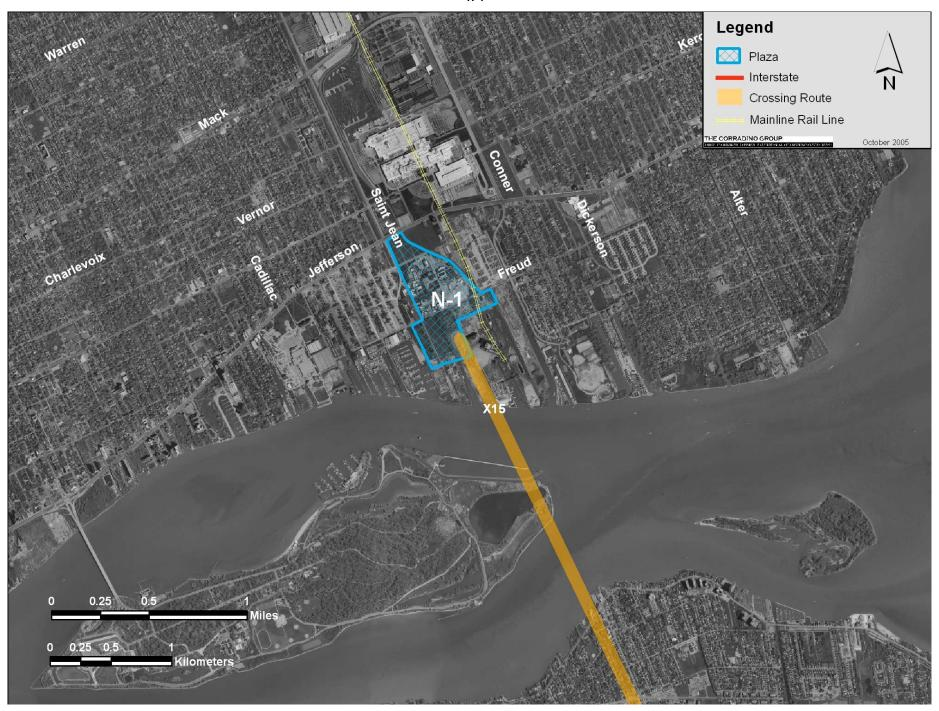
Existing Railroads C-2 through C-4




Existing Railroads II-2 through II-4

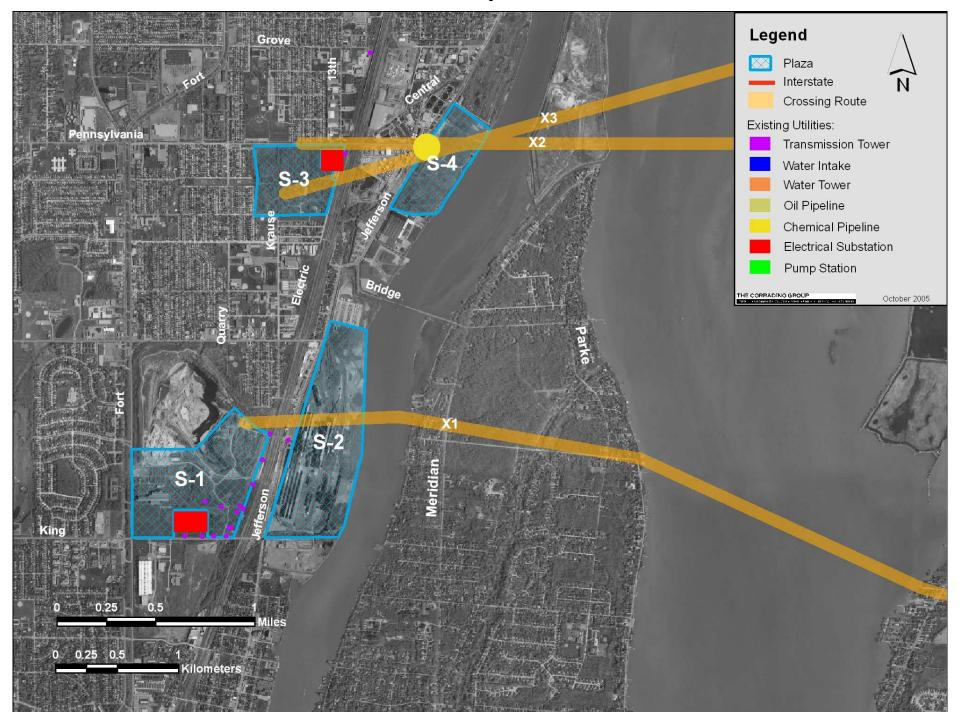


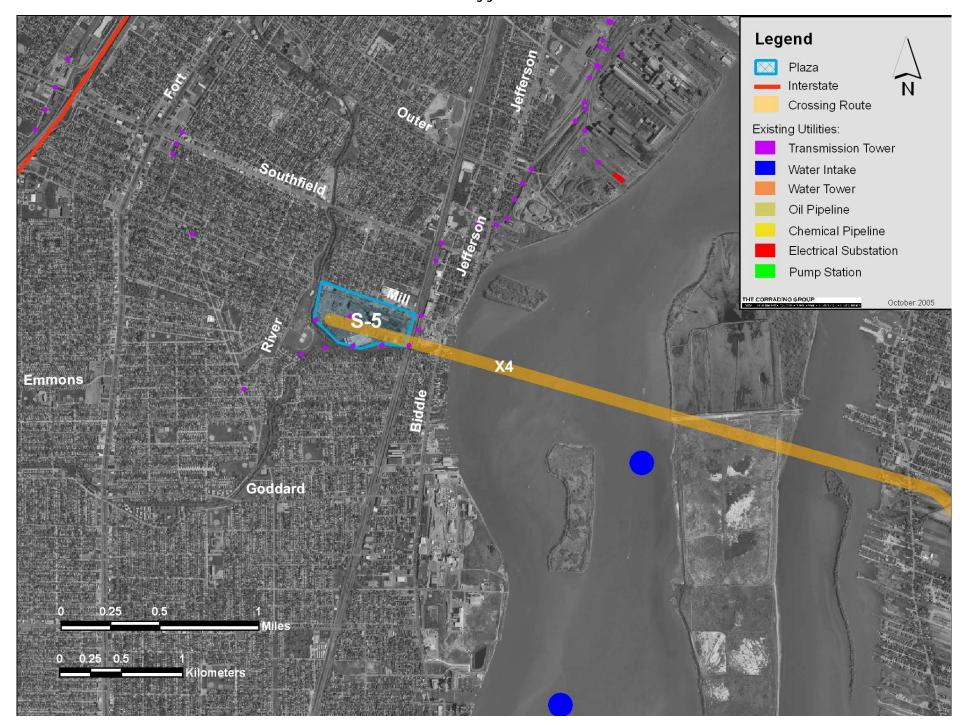
Existing Railroads N-1



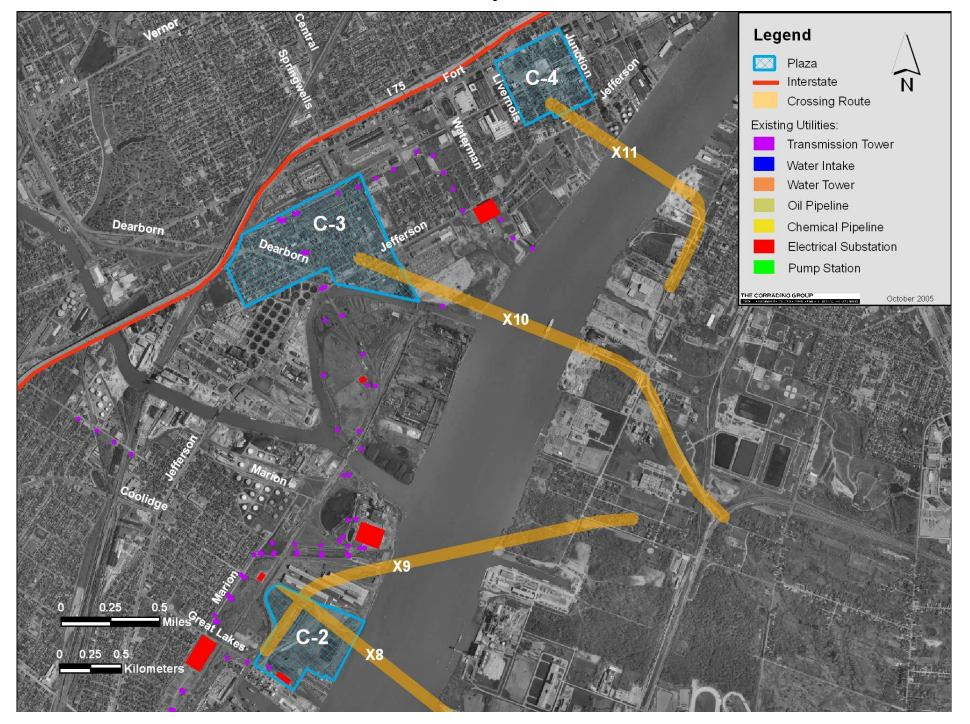


Utilities S-1 through S-4

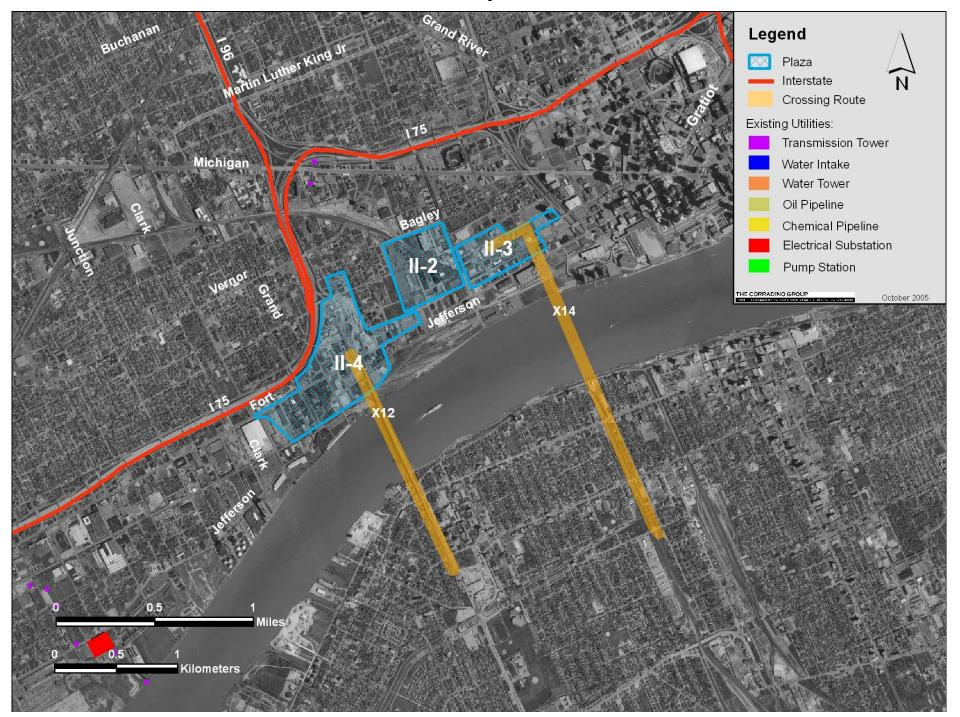


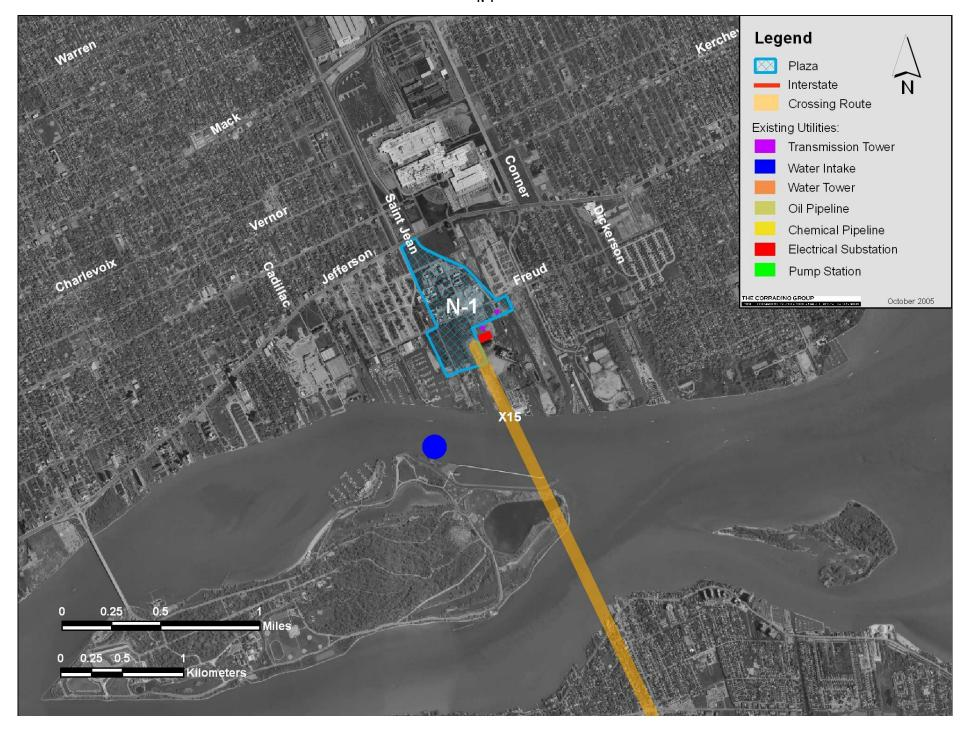


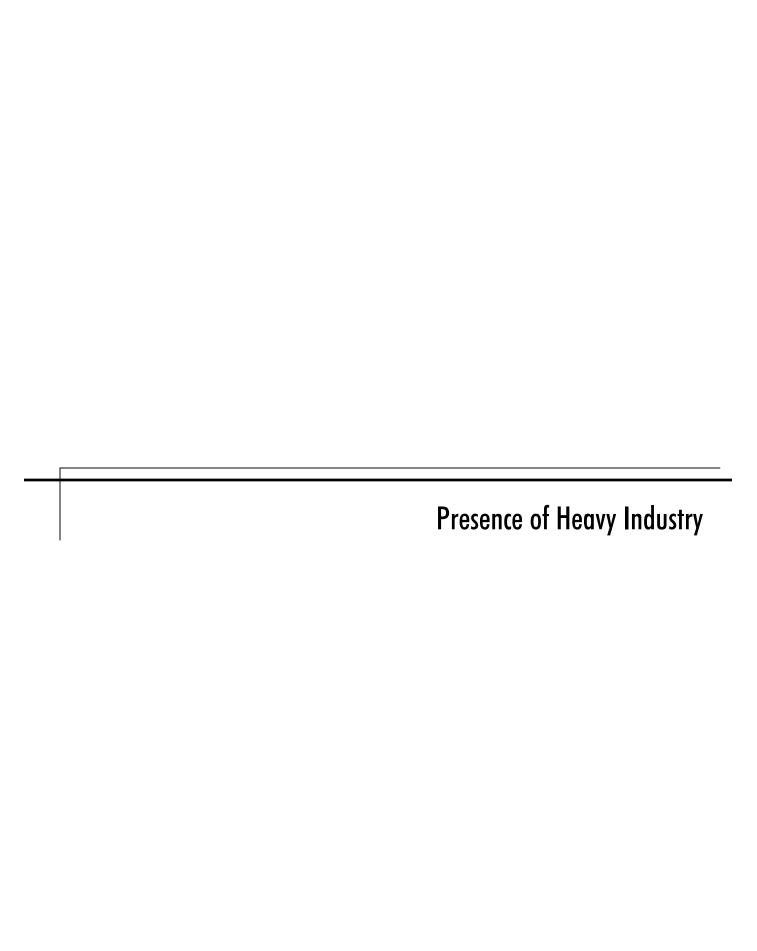
Utilities C-2 through C-4



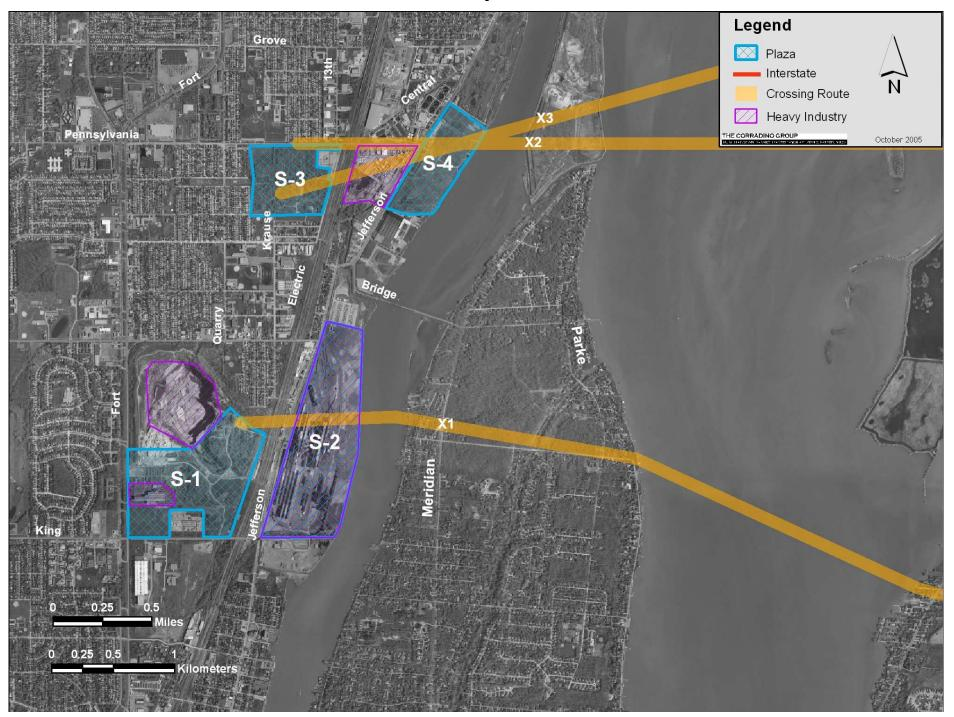
Utilities II-2 through II-4





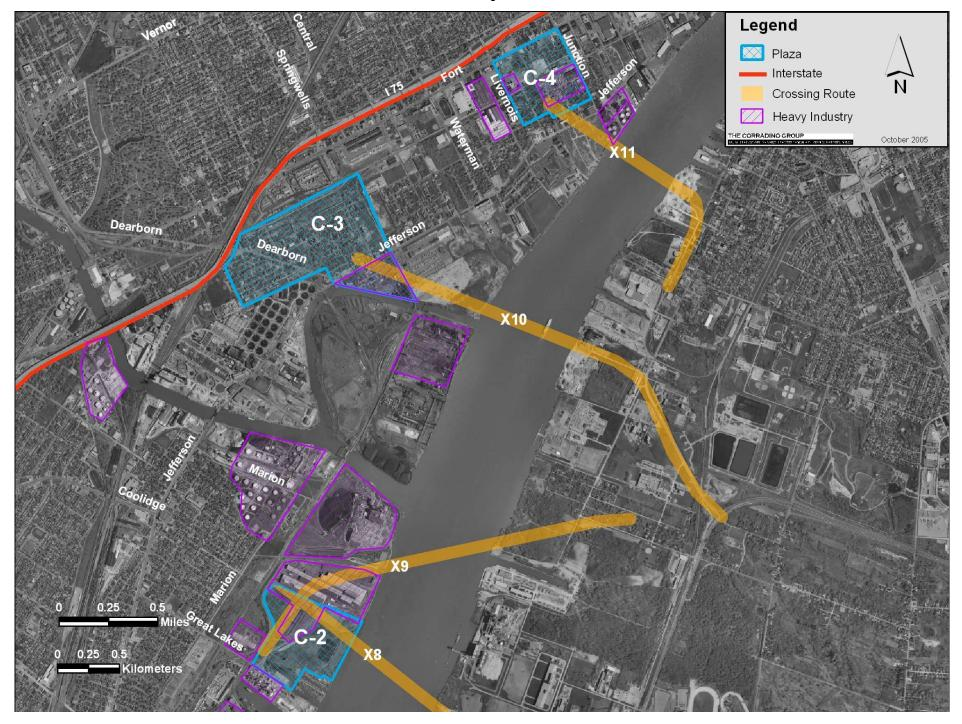


Heavy Industry S-1 through S-4

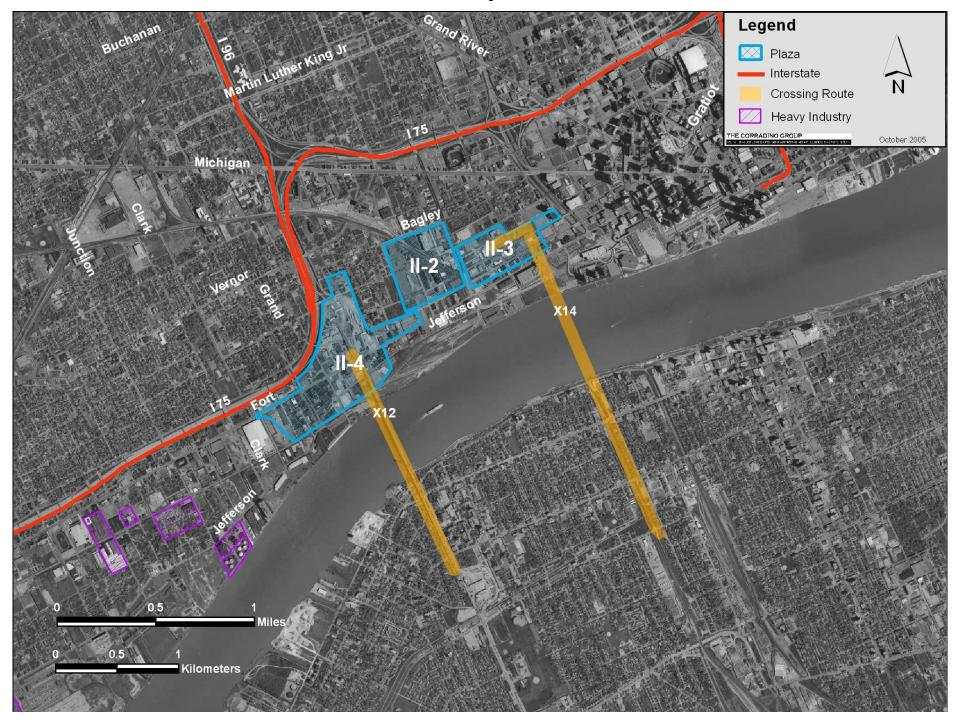


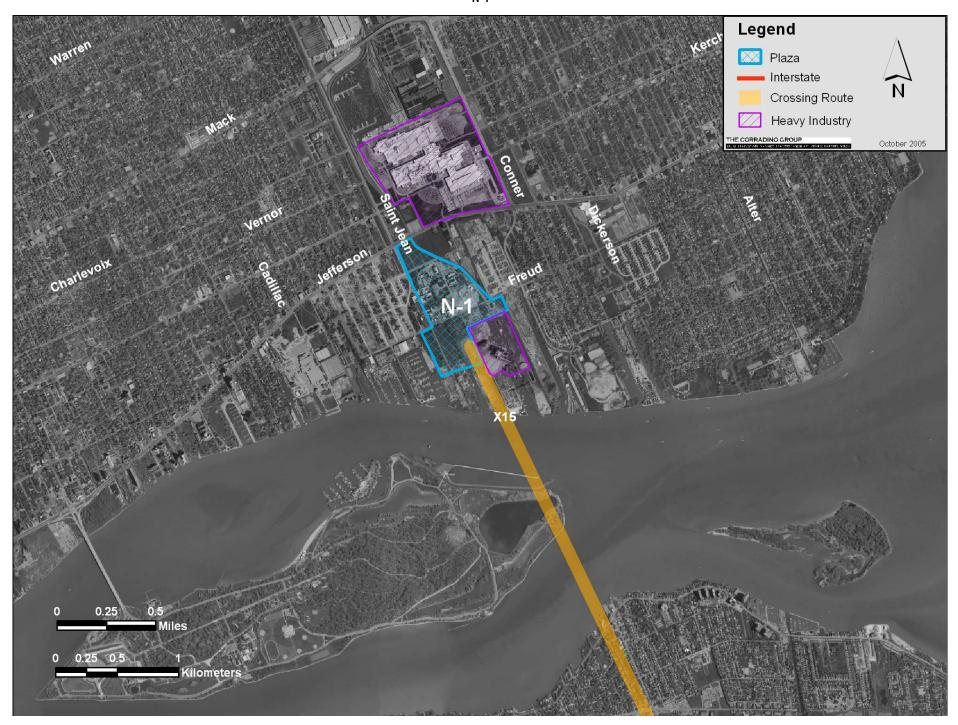



Heavy Industry C-2 through C-4



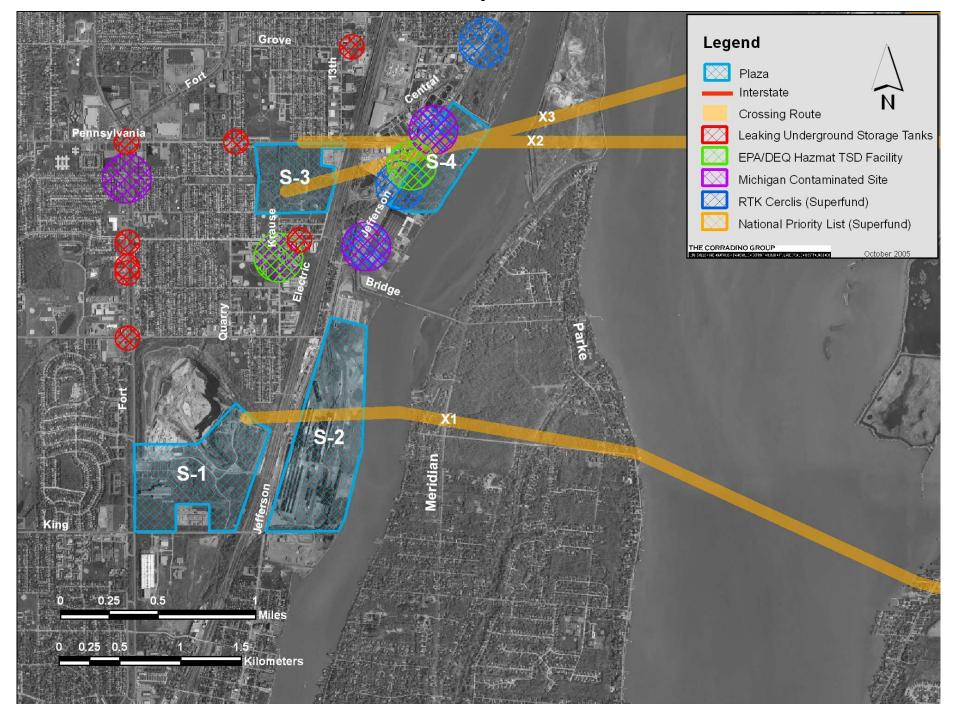
Heavy Industry II-2 through II-4

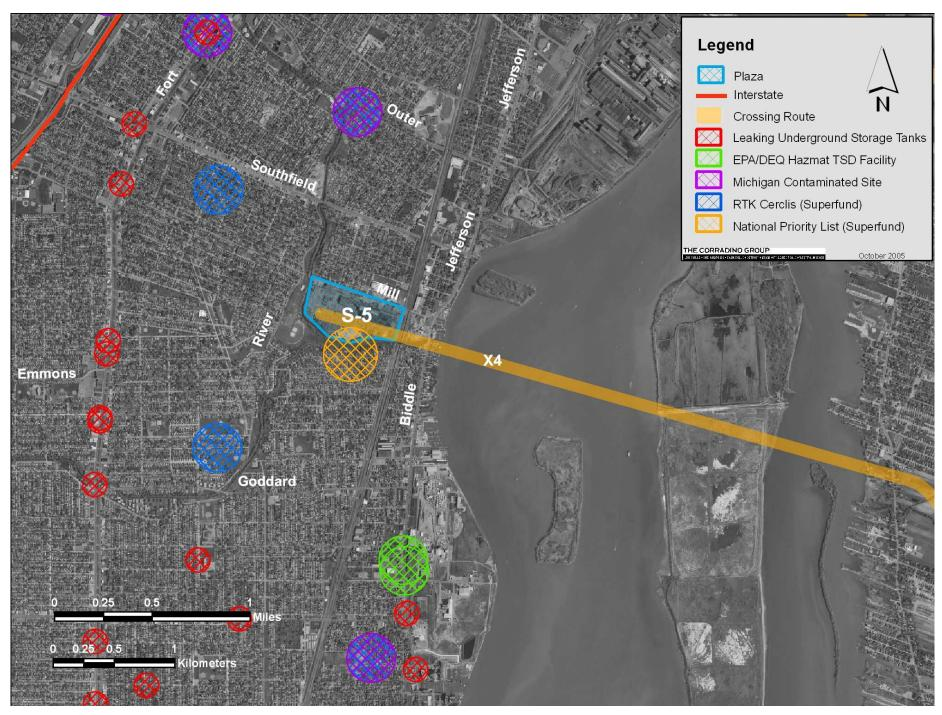




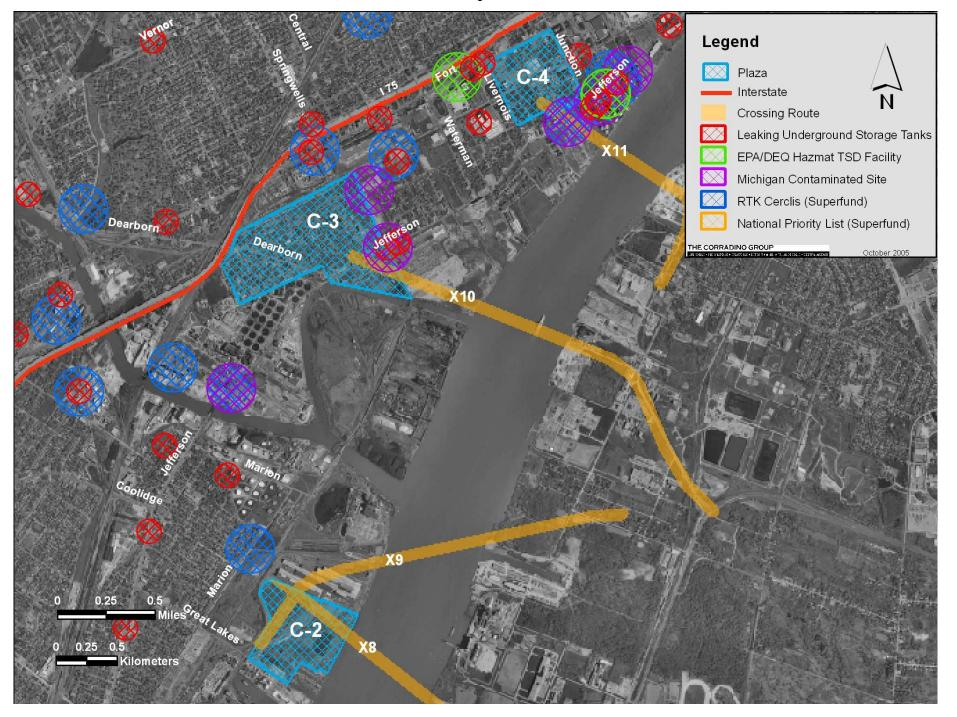


Contaminated Sites S-1 through S-4

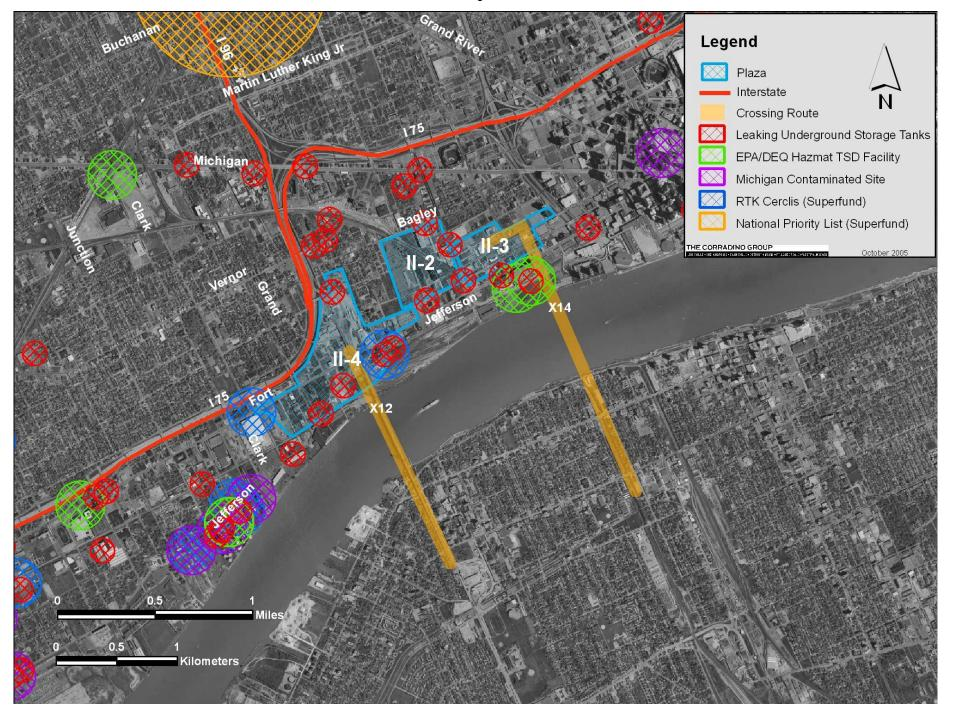


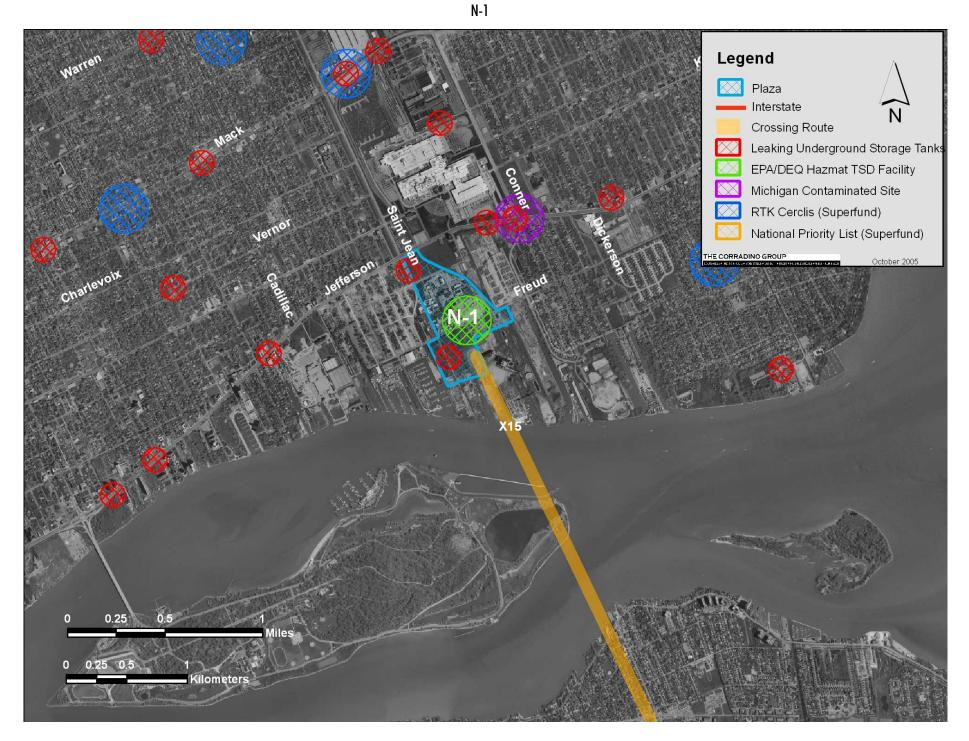



Contaminated Sites C-2 through C-4



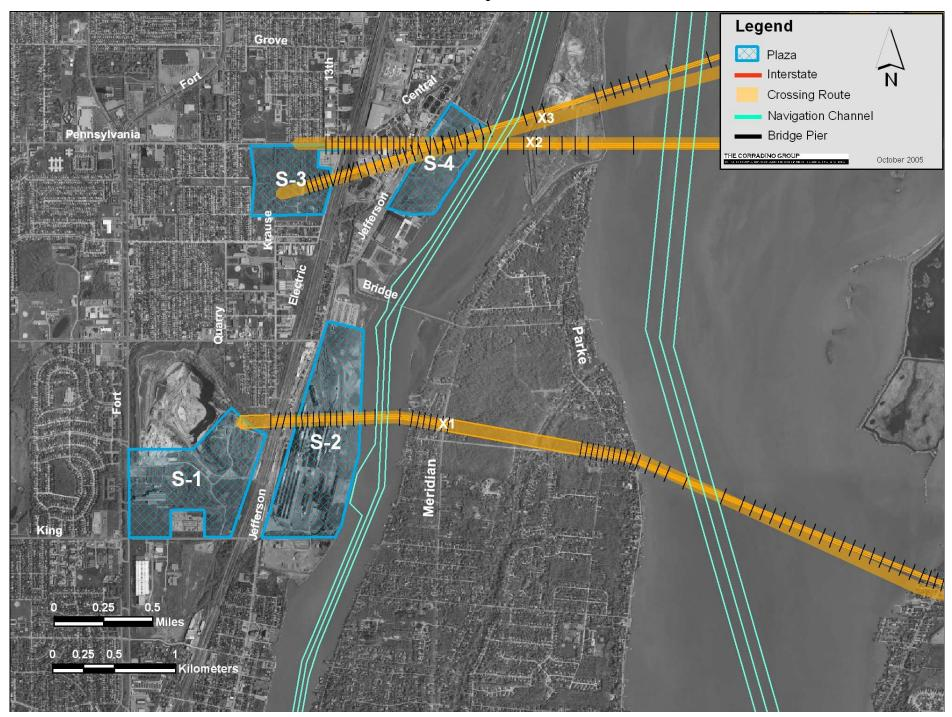
Contaminated Sites II-2 through II-4

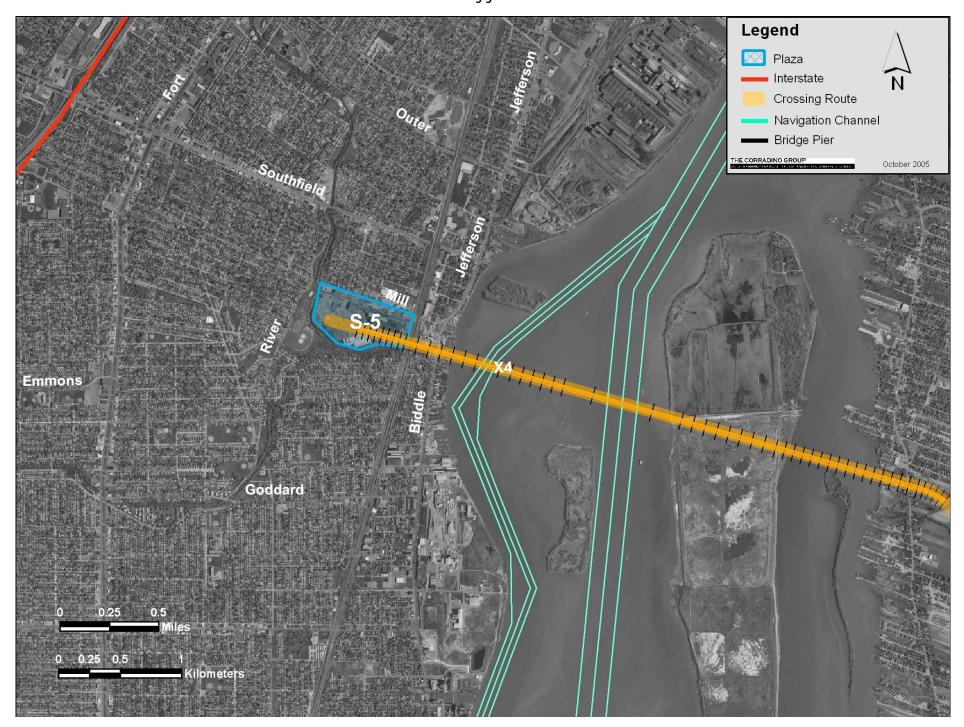




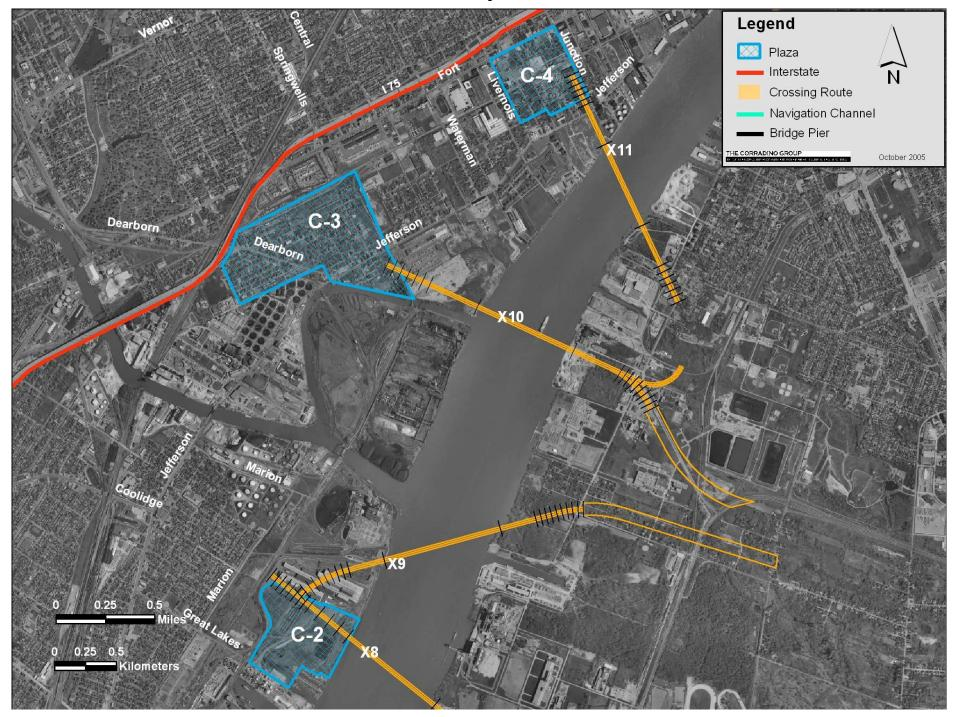


Bridge Structure and Piers S-1 through S-4





Bridge Structure and Piers C-2 through C-4



Bridge Structure and Piers II-2 through II-4

